
The Long and Winding Road to Missanabie: A Journey Through Time and Nature

The Road to Missanabie is a historical and scenic highway that winds its way through the remote wilderness of northern Ontario. Built in the early 1900s to support the logging industry, the road today offers travelers a unique opportunity to experience the rugged beauty of the Canadian Shield and learn about the rich history of the region.



The Road to Missanabie: and other motorcycle road

tales by Nick Adams

★ ★ ★ ★ ★ 4.5 out of 5 Language : English File size : 42507 KB Text-to-Speech : Enabled Screen Reader : Supported Enhanced typesetting: Enabled Word Wise : Enabled Print length : 142 pages Lending : Enabled



The road begins in the town of Hearst, Ontario, and stretches for over 200 kilometers to the community of Missanabie Cree First Nation. Along the way, it passes through a variety of landscapes, including dense forests, sparkling lakes, and rolling hills. The road is also home to a number of historical sites, including abandoned logging camps and railway stations.

One of the most popular attractions along the Road to Missanabie is the Missanabie River. This beautiful river is home to a variety of fish species, including walleye, pike, and bass. The river is also a popular destination for canoeing, kayaking, and fishing.

In addition to its natural beauty, the Road to Missanabie is also home to a rich cultural history. The region was once home to the Ojibwe people, who lived off the land and hunted, fished, and trapped. In the late 1800s, the arrival of European settlers led to the establishment of logging camps and the construction of the railway. The road played a vital role in the development of the region, providing access to resources and transportation for goods and people.

Today, the Road to Missanabie is a popular destination for tourists and outdoor enthusiasts. The road offers a unique opportunity to experience the beauty of the Canadian Shield and learn about the history of the region. Whether you're looking for a scenic drive, a fishing adventure, or a historical exploration, the Road to Missanabie is sure to have something for you.

History of the Road to Missanabie

The Road to Missanabie was built in the early 1900s to support the logging industry. The road was originally a rough trail, but it was gradually improved over the years. In the 1920s, the road was extended to Missanabie Cree First Nation, and in the 1950s, it was paved.

The road played a vital role in the development of the region. It provided access to resources and transportation for goods and people. The road also helped to open up the region to tourism and recreation.

In the 1970s, the logging industry began to decline, and the Road to Missanabie fell into disrepair. However, in the 1990s, the road was restored and reopened to traffic. Today, the road is a popular destination for tourists and outdoor enthusiasts.

Culture of the Road to Missanabie

The Road to Missanabie is home to a rich cultural history. The region was once home to the Ojibwe people, who lived off the land and hunted, fished, and trapped. In the late 1800s, the arrival of European settlers led to the establishment of logging camps and the construction of the railway.

The road played a vital role in the development of the region, providing access to resources and transportation for goods and people. The road also helped to open up the region to tourism and recreation.

Today, the Road to Missanabie is a popular destination for tourists and outdoor enthusiasts. The road offers a unique opportunity to experience the beauty of the Canadian Shield and learn about the history of the region. Whether you're looking for a scenic drive, a fishing adventure, or a historical exploration, the Road to Missanabie is sure to have something for you.

Natural Beauty of the Road to Missanabie

The Road to Missanabie is a scenic highway that winds its way through the remote wilderness of northern Ontario. The road passes through a variety of landscapes, including dense forests, sparkling lakes, and rolling hills. The road is also home to a number of waterfalls, rivers, and streams.

The natural beauty of the Road to Missanabie is breathtaking. The road offers travelers a unique opportunity to experience the rugged beauty of the Canadian Shield. Whether you're looking for a scenic drive, a fishing adventure, or a hiking expedition, the Road to Missanabie is sure to have something for you.


Here are some of the most popular attractions along the Road to Missanabie:

- Missanabie River: This beautiful river is home to a variety of fish species, including walleye, pike, and bass. The river is also a popular destination for canoeing, kayaking, and fishing.
- Missanabie Lake: This large lake is a popular destination for fishing, boating, and swimming. The lake is also home to a number of islands, which are perfect for camping and exploring.
- Onakawana Falls: These beautiful waterfalls are located along the Missanabie River. The falls are a popular destination for hiking, photography, and swimming.
- Quetico Provincial Park: This large park is home to a variety of lakes, rivers, and forests. The park is a popular destination for hiking, camping, and fishing.
- Lake Superior Provincial Park: This park is home to a beautiful stretch of coastline along Lake Superior. The park is a popular destination for hiking, camping, and swimming.

The Road to Missanabie is a unique and beautiful highway that offers travelers a glimpse into the history, culture, and natural beauty of northern Ontario. Whether you're looking for a scenic drive, a fishing adventure, or a

historical exploration, the Road to Missanabie is sure to have something for you.

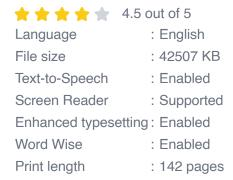
So what are you waiting for? Start planning your trip today!



The Road to Missanabie: and other motorcycle road

tales by Nick Adams

Lending






: Enabled



The Quirky Tourist Guide To Ushuaia: The Gateway To Antarctica

Ushuaia, the southernmost city in the world, is a fascinating place to visit. It's a...



Preparation and Support for Teacher Assessment: Leckie Complete Revision Practice

Teacher assessment is an important part of physical education (PE) in the United Kingdom. It is used to assess students' progress and achievement in PE, and to provide...